
Boreen Point Floods 2022

By John & Nikki Olds



24 hr rainfall totals in our local area

	Rainfall (mm) 24 totals	Tewantin	Boreen Point	Pomona	Cooroy
	Tuesday 22/2	2.0	2.0	0.0	2.0
Ser Co	Wednesday 23/2	145	169	<mark>361</mark>	<mark>217</mark>
	Thursday 24/2	3.4	9.0	9.0	12
	Friday 25/2	66	81	<mark>415</mark>	164
	Saturday 26/2	<mark>369</mark>	<mark>420</mark>	<mark>541</mark>	<mark>313</mark>
	Sunday 27/2	61	87	147	61
1	Monday 28/2	0.6	0.0	77	7
A Star	Tuesday 29/2				

SATURDAY 26/2 - 24 hr total of 420mm



Walkway through to the viewing platform

Boreen Parade



SATURDAY 26/2 - 24 hr total of 420mm



Locals filling sandbags in preparation for the rising flood waters



Lake Cootharaba Sailing Club and across the road - Boreen Parade

SATURDAY 26/2 - 24 hr total of 420mm

Picnic tables and BBQs are **disappearing**!





The oval was great for skim boarding!






Boreen Parade residences





Foreshore Viewing platform – underwater



Blue-tongue (lizard) playground



Bush 'walking track' down to the campground





Campground Emergency Assembly Area





Damage to property - Noosa Council campground residence and private residence





Campground kitchen shed


Main amenities block



Far amenities block



Sports and Rec oval - too deep for skimming now!!



What an adventure!





The aftermath...

Erosion at the main beach.....

Then flooding again in May











The <u>naturally</u> <u>uninterrupted</u> Dunn's Beach

30th October 2022!! quite unscathed !!

